# **TPOs of Ceylon / Sri Lanka**

By Keith Morris

#### **Origins of Ceylon's Railways**

A railway for Ceylon was first considered in 1842 but it was not until 1865 that the first section of track was opened for traffic from Colombo to Ambepussa as part of the line to Kandy which was completed in 1867. From this date the expansion of a network of lines covering the country continued until the railway system covered over one thousand miles of track.

The Government Railways are state owned and run and were initially constructed to serve the needs of the planters to open up the country.

**Post Offices on the Main Line** From 1 January 1867 the Colombo-Kandy mails were conveyed by train between Colombo and Ambepussa and the Royal Mail coach which used to travel between Colombo and Kandy was then used to convey mails and passengers between Ambepussa and Kandy.

From 1 August 1867 the mails were conveyed the whole journey between Colombo and Kandy by rail.

The railway stations on this line were at Kelani. Mahara, Henaratgoda, Veyangoda, Polgahawela, Ambepussa, Rambukkana, Kaduganuwa and Peradeniva. Post Offices at Kaduganuwa and Polgahawela had been established in 1851 and 1866 respectively and in 1868 issued with numeral were

KANKESANTURAI JAFFNA TALAIMANNAR NORTHERN LINE TRINCOMALEE MADAWACHCH NURADHAPURA STERN LINE UTTALAM PUTTALAM LINE MAHO CHILAW MATALE MATALE LINE POLGA MAIN LINE KANDY PERADENIYA UDAPUSSELI LINE AWA RACALLA BADULLA COLOMBO BANDARAWELA KELANI VALLEY LINE OPANAKE COAST LINE GAL MATARA Broad Guage 5' 6" +++++++ Narrow Guage 2'6"

obliterators 38 and 68 to cancel adhesive stamps. Postal receiving offices were opened at the remaining railway stations on this line by 1869.

The earliest postal markings discovered from any of the receiving offices were on envelopes bearing Peradeniya date stamps for 1881. The adhesive stamps were cancelled by barred obliterators.

However, examples of manuscript markings from the railway post offices at Veyangoda and Ambepussa have been discovered. Of the three examples known from Veyangoda marking one is on an envelope with a shilling adhesive dated 31 October 1871 whilst the other two and the Ambepussa marking are on envelopes with 48 cents adhesives cancelled by barred obliterators.

The Veyangoda markings are written in red ink and the Ambepussa in black ink. (Other dates recorded; Veyangoda 8 July '72; Ambepussa 9.10.73).

#### **Railway Line Cancellations**


Cancellations were occasionally used in the late 1880's-early 1890's on mail carried on the railways. Two types are known:





Single ring 'Colombo/KL' (26 mm diameter) used on the Kandy Line between Peradeniya and Colombo. Seen 1888-1892.

Single ring 'Colombo/SL' (26 mm diameter) used on the Seaside Line between Galle and Colombo. Cut outs seen 1891 (no cover has been recorded).



Cover to Colombo with backstamp of Colombo / KL dated December 1891

in the second se
" Colon heperdent"
· Colombo

Cover with stamp cancelled by Colombo / KL dated December 1889

# **Travelling Post Offices**

The introduction of Travelling Post Offices in Ceylon at the end of the 19th Century was intimately connected with the development of the Tea Industry in the Island.

When coffee, Ceylon's major crop, was disastrously destroyed by coffee rust blight in the 1870's, a tea industry was encouraged to replace it. This entailed training a large number of planters and estate managers to supervise the all-the-year-round labour force needed with the new crop. These planters were engaged in the United Kingdom, particularly from Scotland, for a period

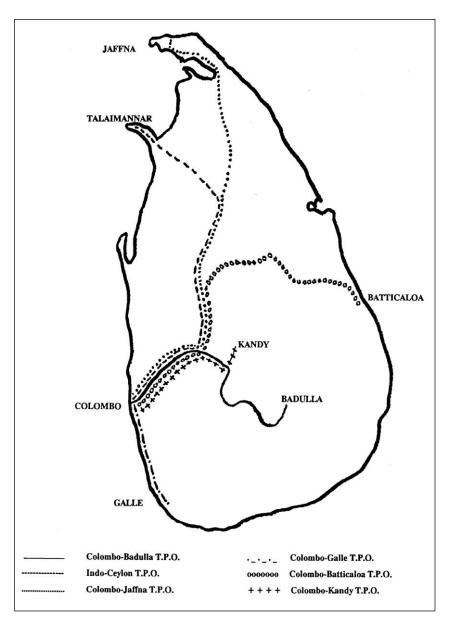
normally of 3 years at a salary of £100 a year, from which the fare to Ceylon sometimes had to be repaid.

It was to satisfy the needs of these up-country tea planters and their assistants to have the Colombo evening newspapers delivered as soon as possible that the travelling post offices were introduced in Ceylon probably on 1 March 1892.

Seven TPO routes have been reported.

Extract of Sri Lanka Railway's Train Timetable for January 2006

Train No	Name	Departure Station	Time	Arrival Station	Time	Frequency	Other Info
45	Night Mail	Colombo-Fort	19:40	Badulla	6:30	Daily	2nd & 3rd Class
46	Night Mail	Badulla	17:45	Colombo-Fort	4:40	Daily	2nd & 3rd Class
47	Night Mail	Colombo-Fort	22:00	Badulla	8:45	Daily	1st Class – Berths 2nd & 3rd Class Sleeperettes
48	Night Mail	Badulla	19:50	Colombo-Fort	5:50	Daily	2nd & 3rd Class Sleeperettes
50	Night Mail	Matara	18:30	Trincomalee	8:45	Daily	Dep.Via Colombo-Fort at 22:30 2nd & 3rd Class
51	Night Mail	Trincomalee	17:00	Matara	7:15	Daily	Dep.Via Colombo-Fort at 3:15 2nd & 3rd Class

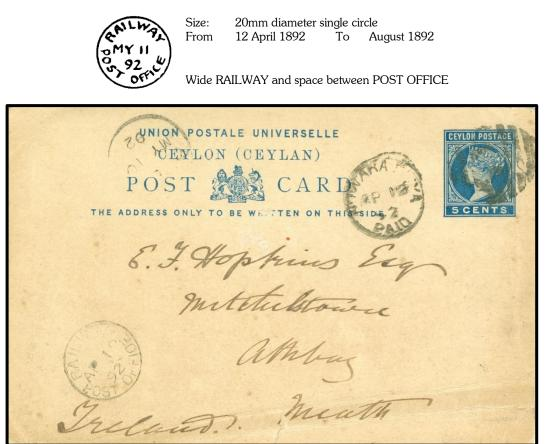


## COLOMBO - BADULLA TPO (178 Miles)

The first travelling Post Office was introduced between Colombo and Peradeniya Junction (70 miles) and operated in a 3rd class railway carriage adapted for the purpose which was used until 1909 when a special van was constructed by the Ceylon Government Railway for use as a TPO.

In 1923 the name was altered to "Kandy Travelling Post Office" and on 11 December 1929 became the "Bandarawela Travelling Post Office" when the TPO was extended to Bandarawela.

On 1 March 1965 the Bandarawela TPO was extended to Badulla and became the Badulla TPO.



Stationery card from Nuwara Eliya to Ireland with transit mark dated April 1892





Size: 20mm diameter single circle From 14 October 1892 To 9 August 1894

# Narrow RAILWAY and POSTOFFICE one word

	චණත්තය පිටලියනකට පවතක් වේපත්වේ පියනු ංකාන්ගාලා	THE REAL
かいいしんもうごう …たんてん	THE ADDRESS OTHOROGEN WRITTEN ON THIS SIDE E. A. Staples, Egge	NANNOW BUILDE
Noran.	Conton eyais A Colombo.	

Stationery card to Colombo with transit mark dated January 1894

UNION POSTALE UNIVERSELLE CEYLON (CHWAN) POST CARD
IUSI STREED
THE ADDRESS ONLY TO BE WRITATEN ON THIS SIDE.
Pin Pin
Elitor Boys own Paper
Cartor 1
56 Patermonter Row
56. l'aternater los
The fail weight
contractor
20
6C.

Stationery card to Colombo with transit mark dated December 1892



Size: 26mm diameter single circle From December 1894 To January 1898

RAILWAY above, POST OFFICE below



Stationery card to Colombo with transit mark dated June 1896



Stationery card to Colombo with transit mark dated February 1896



26mm diameter single circle July 1898 To 17 June 1900

During Jan - June 1900 year shown as 19. Reading continuous RAILWAY POST OFFICE: constant dent in outer ring between Y-P.



Cover from Trincomalee to Dublin with backstamp dated May 1899




Stationery cover to Colombo with backstamp dated November 1898



Size: 26mm diameter single circle From 1 May 1900 To 24 May 1902

During 1900 year shown as 00. Reading continuous RAILWAY POST OFFICE (larger lettering)



Stationery cover to Colombo from Jaffna with backstamp dated October 1900

PO THE ADDRESS ONL SI மேல்வலாக രെശ്രളപ്പം 5 N re 16 5/02 6 · alonelin

Stationery card to Colombo from Polgahawela with transit mark dated September 1901



Size: 24mm diameter single circle From March 1902 To March 1904

Reading continuous RAILWAYPOSTOFFICE (no gaps between words)

THE ADDRESS TO BE WRITTEN ON THIS SIDE bc MY 02

Postcard from Matale to Bexhill-on-Sea with transit mark dated May 1902


France union postale universelle
POST
Abonschighen a Bauls Buguet
Eure 'de La Chapelle Montligeon
Anne
wone

Stationery card from Mannar to Arne, France with transit mark dated December 1902 and hexagonal Ligne N Paq No 6 (Yokohama to Marseille – Yokohama)



Size: 25mm diameter single circle From 7 April 1904 To 11 January 1910

Reading continuous RAILWAY POST OFFICE (month roman numerals)



Redirected postcard from Kandy to Bristol via London with transit mark dated October 1904

POST CARD. THE ADDRESS ONLY TO BE WRITTEN ON THIS SIDE.	
Jotres Jotres J. Rouches de Ah	one

Postcard to Bouches du Rhone, France from Jaffna with transit mark dated May 0904



Size: 27mm diameter single circle From October 3 1916 + Before and after: + RAILWAY POST OFFICE +. One cover seen

Could this mark be the one below which has recently been discovered:



The cover illustrated below addressed to Bombay and the mark has been extracted and illustrated above. It is also 27mm diameter.

This brings up the following questions:

Is this a new mark and was the mark above this one incompletely drawn? Is it a completely new mark? What does the N.S. Ceylon mean?



Cover to Bombay with stamp cancelled by the mark dated April 1917





Size: 27mm diameter single circle From April 1919 To September 1923

#### UP MAIL TPO above. DOWN MAIL TPO above

Size: 25mm diameter single circle UP.B.W.T.P.O. No cover recorded From To DOWN B.W.T.P.O., one cover recorded, From 15 Sept. 1931 To Solid black bar below



Size: 29mm diameter single circle

# **UP BANDARAWELA TPO**

From 21 October 1935 To January 1964

**DOWN BANDARAWELA TPO** From October 1935


To 2 March 1967



Size:  $35 \ge 20 \text{ mm}$  oval single circle January 1964 From То LATE FEE above; NOT PAID below



Size: 21 x 17 mm oval double circle LATE FEE above; NOT PAID below From January 1964



Cover by favour with stamps cancelled in January 1964 and single circle oval Late Fee / Not Paid mark



Cover by favour with stamps cancelled in January 1964 and double circle oval Late Fee / :: Not Paid mark ::

From the second half of the 1960's the slug for the month was replaced by a number. All mails posted in the TPOs had to bear an extra 'Late Fee' in addition to the normal postage. There was also no acceptance of Registered Mail.



Size: 32mm diameter single circle **UP BANDARAWELA TPO** above RELIEF below From To

DOWN BANDARAWELA TPO above RELIEF below From To

Used while awaiting new bi-lingual cancellers



Collectors cover dated February 1971






Size: 28mm diameter single circle UP BADULLA TPO From August 1971 To

# DOWN BADULLA TPOFromAugust 1971To

Sinhalese wording above - English below



Cover by favour dated May 1983

<mark>ធិ្ធ២០ភ្</mark>សា) និសាធិសាភ CEYLON CARD 5 WBAO' Muy Gomes, c/o Zanith advertising Ltd. 107 Barnes Place Colombo7.

Cover to Colombo with stamps cancelled dated August 1971




Size: 35mm diameter single circle


# **DOWN BADULLA TPO**

From September 1981 To 10 May 1983

Sinhalese wording above - English below




Cover by favour dated May 1983





Size: 35mm diameter single circle **DOWN BADULLA TPO** From ? To 2002+

UP BADULLA TPO From ? To 2002+



Cover by favour dated October 2002



Cover by favour dated July 2003 with TRAIN LETTER and LATE FEE PAID

A cover has been found which indicates what could be a further mark in the history of Ceylon/Sri Lanka TPOs.



35mm diameter single circle

To

# **BADULLA RMS**

Size:

From

March 2002

Sinhalese wording above - English below

The top right-hand corner of the mark was very feint and may not be drawn accurately



The cover which is reduced here to 75% was sent to London and was marked Checked 9 in the top left-hand corner and noted in the bottom left "checked for anthrax".

# **INDO-CEYLON TPO (208 MILES)**

With the opening of the Indo-Ceylon Railway on 1 March 1914 the Indo-Ceylon Travelling Post Office was started, using the Indian TPO style of cancellation, between Colombo and Anuradhapura, exchanging mails direct with India.

From 20 November 1926 the TPO was extended to Talaimannor Pier, from whence steamers of the South Indian Railway conveyed mail and traffic the 22 miles across the Palk Straits to Dhanushkodi.

The use of the service appears to have been much reduced from 1937 and the facts that Messrs Tata's Air Mail Service from Colombo to Madras was inaugurated 28 February 1938, operating four times per week in both directions, must have some bearing on this matter, although I have pieces dated June and July 1939.

The Indo-Ceylon TPO was suspended during WWII and has never been reintroduced.

Cancellations used:



Size: 25mm diameter single circle **INDO CEYLON UP TPO** From December 1918 To September 1926 **INDO CEYLON DOWN TPO** From December 1918 To September 1926

Indian type canceller



Sinhalese written cover with stamp on reverse and cancelled by the Up TPO in September 1920



Size: 26mm diameter single circle

**UP INDO CEYLON TPO** From October 1927 To October 1935 SET 1 + SET 2

DOWN INDO CEYLON TPO From October 1927 To October 1935 SET 1 + SET 2

Indian type canceller

Sources in the constant of the second of the

Jo. RM.AR.AR. R.M. runa chalam chettiya Devaliotta Ramanad Distri

Up Indo Ceylon TPO – Set 2 dated January 1932



Down Indo Ceylon TPO – Set 1 dated February 1935

BY AIR MAIL PAR AVION Via London + Ranachi H. C. Cocks by. Land vertiemen of Colombo Ceyton

Down Indo Ceylon TPO – Set 2 dated September 1930



Size: 28mm diameter double circle

UP INDO CEYLON TPO From 1935 To 1939

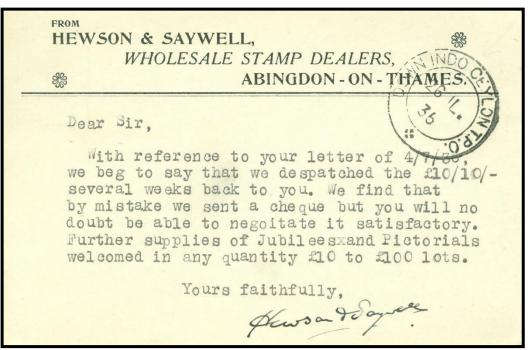


Cover to Devakottai, India with stamp on back cancelled in August 1938



Size: 28mm diameter double circle

DOWN INDO CEYLON TPO From November 1935 To June 1939 :: stop at base



By Air Mail from Oxford to Kandy with backstamp dated July 1936

# COLOMBO - JAFFNA TPO (256 Miles)

A van called the Jaffna Travelling Post Office was attached to the Kankesanturai train between Colombo and Anuradhapura from 15 May 1924.

At this time the Indo-Ceylon TPO was already operating a service between these stations, but attached to a separate train and the two TPOs continued to operate until 1926 when the Indo-Ceylon TPO was extended to Talaimannar Pier.

Cancellations used:




59

Size: 25mm diameter single circle JAFFNA TPO UP From August 1926 To 1928 JAFFNA TPO DOWN From August 1926 To 1928 The Jaffna TPO ceased from 19 May 1930 but was restarted in 1946

Size: 26mm diameter single circle

**UP JAFFNA TPO** From March 1946 To 10 May 1983

**DOWN JAFFNA TPO** From March 1946 To October 1980



Commercial cover with 2 strikes of Up Jaffna TPO dated October 1947



Cover by favour dated October 1959



Size: 26mm diameter single circle UP JAFFNA TPO From To DOWN JAFFNA TPO From To With 1 below; no date beyond year slug 5 (cut out only seen)



Size: 32mm diameter double circle UP JAFFNA TPO From October 1973 To DOWN JAFFNA TPO From October 1973 To Sinhalese and Tamil wording above – English below

Size: 32mm diameter double circle

# SAFFNA SAFFNA 19 7 69 ... PELIEF

DOWN JAFFNA TPO From July 1969 To 10 May 1983

DOWN JAFFNA TPO above; RELIEF below



Cover by favour dated February 1971



Size: 35mm diameter single circle

UP JAFFNA TPO From September 1981 To

DOWN JAFFNA TPO From September 1981 To

Sinhalese and Tamil wording above – English below

# COLOMBO - GALLE TPO (70 Miles)

The Galle Travelling Post Office operated from 17 November 1926 until 13 March 1938 when it was replaced by a system of direct despatches; however, this TPO was brought back into use again in 1941.




Size: 29mm diameter double circle

То

UP GALLE TPO From October 1935

**DOWN GALLE TPO** From October 1935 To




# Cover by favour dated May 1983



Cover by favour dated January 1964


20005363	Size: 35mm diameter sing	le circle
000, 15 9 00, 000, 000, 000, 000, 000, 000, 00	<b>UP GALLE TPO</b> From September 1981	То
81 0	<b>DOWN GALLE TPO</b> From September 1981	То
GALLE	Sinhalese and Tamil wording	g above – English below
Sonece eso	Sole and * 0.	SONCE CONTRACTOR
DA	LOSVENOR BR.	DGE ROAD

Cover by favour dated May 1983




ize: 35mm diameter single circle

0	<b>UP GALLE TPO</b> From	То	2002+
	<b>DOWN GALLE TPO</b> From	То	2002+



Cover by favour dated October 2002



Cover by favour dated October 2002

# COLOMBO - BATTICALOA TPO (190 Miles)

The Batticaloa Travelling Post Office was inaugurated on 20 January 1964 by a ceremony at the Fort Railway Station by the Ceylon Minister of Works and Posts, Mr MP de Z Siriwardena.

Size:


Cancellations used:



28mm diameter single circle


UP BATTICALOA TPO From September 1964 To DOWN BATTICALOA TPO From September 1964 To

Sinhalese and Tamil wording above – English below



Cover by favour dated May 1983





Cover by favour dated May 1983






UP BATTICALOA TPO From September 1964 To October 1971

#### **DOWN BATTICALOA TPO** From September 1964 To October 1971

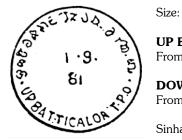
Sinhalese and Tamil wording above – English below



Cover by favour dated



Cover by favour dated



UP BATTICALOA TPO From September 1981 To DOWN BATTICALOA TPO From September 1981 To

35mm diameter single circle

Sinhalese and Tamil wording above – English below

# COLOMBO - KANDY TPO (74 Miles)


An independent Travelling Post Office to Kandy commenced operating on 3 October 1972.




Size: 29mm diameter single circle

UP KANDY TPO From September 1981 To 10 May 1983

**DOWN KANDY TPO** From September 1981 To 10 May 1983 Sinhalese and Tamil wording above – English below



Cover by favour dated May 1983



Cover by favour dated May 1983




Train at Kandy Station – possibly with TPO coach behind engine




Size: 35mm diameter double circle

**UP KANDY TPO** From To

**DOWN KANDY TPO** From



Cover by favour dated October 2002



Cover by favour dated October 2002

# COLOMBO - ANURADHAPURA TPO (126 Miles)

Nothing is known of this TPO but cut outs, possibly from an impression book, are the only examples recorded.



Size: 26mm diameter single circle Anuradhapura TPO UP From 19 January 1944 To Anuradhapura TPO DOWN From 19 January 1944 To

# **RELIEF TPO**

Allocation unknown but cut out, possibly from an impression book, has been recorded.

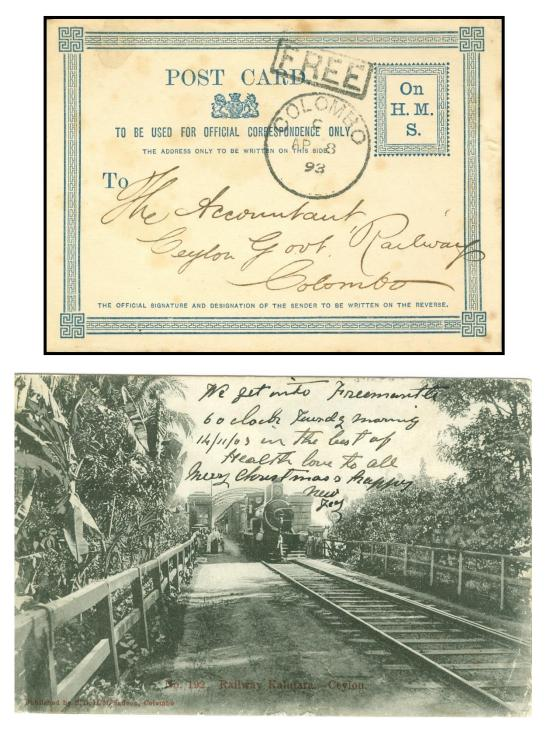


Size: 26mm diameter single circle

Cut out only dated 54 in manuscript


# **OFFICIAL POSTCARDS**


Official postcards are found 'On Her Majesty's Service' issued by the Ceylon Government Railways. Earlier examples have a boxed FREE handstamp but from 1892 'On HMS' official postcards (Higgins and Gage 1:2:3) were issued by the Ceylon Government Railway from the General Manager's Office (Railway GMF1 Acknowledgement Card) and from the Engineer, Way & Works Office (Railway EF16 Acknowledgement Card). Doubtless there are other cards.

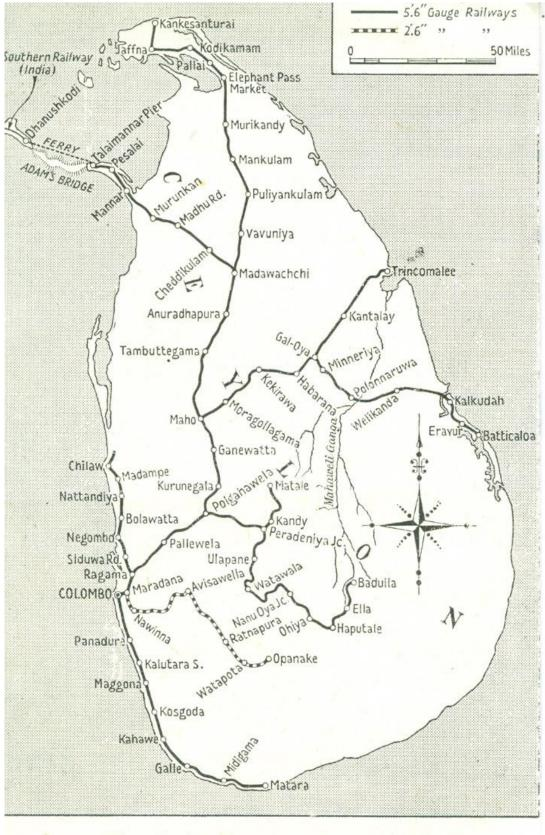


Sources:

The Travelling Post Offices of Ceylon – Derek Walker TPO – Journal of the TPO & Seapost Society Railways of Sri Lanka – Dr David Hyatt http://www.imagesofceylon.com/ioc-transport10.htm







The Ceylon Government Railway

# The Main Routes Described:

#### Main (Up Country) Line

The principal line is the broad gauge (5'6") line from Colombo to Badulla, serving the tea growing areas.

Station	Mileage from	Feet above	Date	Journey Time
	Colombo	Sea Level	Opened	from Colombo
Colombo (Fort)				
Colombo (Maradana)		16		
Kelaniya		14		
Hunupitiya	0.50	11	2.10.1865	
Ragama (previously Mahara)		13		
Heraratgoda (now Gampaha)		36		
Veyangoda (also known as Pattalagedara)		61		1.00 hour
Mirigama	30.25	164		
Ambepussa (also known as Keenadeniya)	34.50	182		
Allawa	40.25	190	1.11.1866	
Polgahawela (junction for Northern Line)	45.25	244		1.75 hours
Rambukkana (also Known as Alagalla)	52.00	290		
Kadugannawa (here is Sensation Rock)	65.00	1690	1.8.1867	2.75 hours
Peradeniya (junction for Kandy & Matale Line)	70.50	1553		3.50 hours
Gampola	78.25	1572	1 10 1074	4.00 hours
Ulapana	82.75	1846	1.12.1874	
Nawalapitiya	87.25	1913	•	4.50 hours
Galboda	94.50	2581	4 < 1004	
Watawala	100.25	3259	4.6.1884	
Rozelle	103.50	3742		
Hatton	108.25	4141		6.75 hours
Kotagala	111.25	4065	20.11.1884	
Talawakele	115.75	3932		7.75 hours
Watagoda	120	4400		
Nanuoya (junction for Nuwara Eliya & Uda	128	5291	20.5.1885	
Pussellawa Line)				9.25 hours
Ambawela	137	6064		
Pattipola	139	6224	19.6.1893	
Ohiya	143.50	5902		
Haputale	153.50	4765		12 hours
Diyatalawa	156.75	4367	3.9.1894	
Bandarawela	160.50	4036		12.75 hours
Ella			1.7.1918	
Demodera	171.50		21.3.1921	
Badulla	180.75		5.2.1924	15.25 hours

#### **Matale Line**

The Matale Line broad gauge (5'6'') extends northwards from Peradeniya Junction and serves the Kandy District.

A TPO to Kandy commenced operating in 1972.

Station	Mileage from	Feet above	Date	Journey Time
	Colombo	Sea Level	Opened	from Colombo
Peradeniya (New)	70.5	1572	1.8.1867	3.5 hours
Kandy	73.75	1602		3.75 hours
Mahaiyawa		1726		
Katugastota		1534	4.10.1880	
Wattegama		1620	4.10.1000	
Ukuwela		1292		
Matale	91.25	1208		5.25 hours

## Coast (Seaside) Line

A broad-gauge line, following the west coast from Colombo to Galle and the South which passes firstly through the suburbs of Colombo and then the coconut plantations of the coastal region

Station	Mileage from Colombo	Date Opened	Journey Time from Colombo
Colombo (Marandana) Colombo (Pettah)	1	16.7.1874	

Station	Mileage from Colombo	Date Opened	Journey Time from Colombo
Colombo (Fort)	1.50		
Slave Island	2.25		
Kollupitiya	3.25		
Bambalapitiya	4.50		
Wellawatta	5.75	1.3.1877	0.50 hours
Dehiwala	7.75	1.3.1077	0.50 Hours
Mt. Lavinia	8.50		
Angulana	11.25		
Lunawa	12.00		
Moratuwa	13.00	13.9.1877	0.75 hours
Panadure	17.50	13.9.1077	1.00 hour
Wadduwa	21.50	1.2.1879	
Kalutara North	26.00	1.2.1079	
Kalutara South	27.25	22.9.1879	1.25 hours
Katukurunda	29.00		
Paiyagala North	31.00		
Paiyagala South	31.75	31.3.1890	
Maggona	33.00	51.5.1090	
Beruwala	35.00		
Alutgama	38.00		1.75 hours
Induruwa	41.50		
Kosgoda	45.25	14.2.1893	
Balapitiya	49.50	14.2.1093	
Ambalangoda	52.50		2.50 hours
Hikkaduwa	60.00		
Dodanduwa	64.00	7.5.1894	
Ginotota	68.25	7.0.1094	
Galle	71.50		3.00 hours

Station	Mileage from	Date Opened	Journey Time from
	Colombo		Colombo
Galle	71.50		
Talpe	78.25		
Ahangama	84.25	17.12.1895	
Weligama	89.50	17.12.1095	4.00 hours
Kamburugamuwa	95.00		
Matara	98.25		4.50 hours

#### **Northern Line**

The Northern broad-gauge line extends from Polgahawela to the north. Begun in 1894 it was constructed both from Jaffna in the north and Polgahawela in the south, meeting for completion in 1905.

The branch line from Madawachchi to Mannar and Talaimannar, where the steamers of the South Indian Railway ferry passengers and goods the distance of 22 miles across the Palk Straits to Dhanushkodi on the Indian mainland was opened  $28^{\text{th}}$  February 1914

Station	Mileage from	Feet above	Date	Journey Time
Station	Colombo	Sea Level	Opened	from Colombo
Polgahawela	45.50			1.75 hours
Potuhera	52.50		14.2.1894	
Kurunegala	58.00			2.75 hours
Wellawa				
Ganewatta				
Maho (junction for Eastern Line)	83.75		1.11.1903	4.00 hours
Ambanpola			1.11.1905	
Galgamuwa				
Talawa				
Anuradhapura	126.25			6.25 hours
Madawachchiya (Jcn fcr Talaimannar and Ferry)	142.25			7.50 hours
Vavuniya				
Mankulam			1.8.1905	
Paranthan				
Elephant Pass	213.75			11.75 hours
Pallai				

Station	Mileage from	Feet above	Date	Journey Time
	Colombo	Sea Level	Opened	from Colombo
Kodikamam			15.9.1902	
Chavakachcheri			15.9.1902	
Chavakachcheri				
Navatkuli				
Jaffna	245.25		11.3.1902	13.75 hours
Chunakam				
Kankesanturai	256.00			

Station	Mileage from Colombo	Feet above Sea Level	Date Opened	Journey Time from Colombo
Madawachchiya	142.25			7.50 hours
Mannar	191.25		12.4.1913	10.50 hours
Talaimannar	208.50			11.75 hours

## Kelani Valley Line

A narrow-gauge line of 2'6" runs east from Colombo to one of the main rubber growing districts of the Island.

No TPO operates on this line.

Station	Mileage from	Feet above	Date	Journey Time
Station	Colombo	Sea Level	Opened	from Colombo
Colombo (Maradana)				
Colombo (Cotta Road)	2.25			
Nugegoda	5.25			
Pannipitiya	10.50		15.9.1902	
Homagama	15.25			
Padukka	21.75			1.25 hours
Waga	27.50			
Kosgama	30.50			
Puwakpitiya	34.50			
Avisawella (junction for Ratnapura Line)	36.75			
Dehiowita	42.50			
Karawanella	45.50		14.9.1903	3.00 hours
Yatiantota	47.75			
Mankulam				

Station	Mileage from Colombo	Feet above Sea Level	Date Opened	Journey Time from Colombo
Avisawella Kurawita	36.75		15.1.1911	
Ratnapura	63.75		17.4.1912	4.25 hours
Dela			1.3.1916	
Opanake	85.50		1.5.1919	6.75 hours

# Udapussellawa Line

This narrow-gauge line of 2'6'' runs from Nanuoya to Ragalla and has a maximum gradient of 1 in 24.

No TPO operates on this line.

Station	Mileage from	Feet above	Date	Journey Time
Station	Colombo	Sea Level	Opened	from Colombo
Nanuoya	128.00	5291	1.8.1903	9.25 hous
Nuwara Eliya	134.25	6198	1.8.1903	10.00 hours
Kandapola		6316	21.12.1903	
Brookside		4981	1.7.1904	
Ragalla	146.75	5818	1.7.1904	12 hours

#### **Puttalam Line**

A broad-gauge line running north coastwise from Colombo to Puttalam serves an important coconut growing zone and the salt industry at Puttalam.

No TPO operates on this line.

Station	Mileage from Colombo	Feet above Sea Level	Date Opened	Journey Time from Colombo
Colombo (Cotta Road)		<b>\$</b>	â	•
Jaela	12.50		9.11.1908	0.75 hours
Negombo	23.00		1.12.1909	1.25 hours
Madampe	43.50		1.6.1914	2.25 hours
Chilaw	50.25		1.3.1916	2.50 hours
Mundel	67.25		19.1.1925	3.50 hours
Puttalam	82.25		By 1927	4.50 hours

# **Eastern Line**

The Batticaloa - Trincomalee broad gauge Light Railway branches from Maho on the Northern Line to Galoya Junction where it separates into two, one branching to Trincomalee while the other runs to Batticaloa.

Station	Mileage from	Feet above	Date	Journey Time
	Colombo	Sea Level	Opened	from Colombo
Maho	84.75		F 1 100F	4.00 hours
Kekirawa	115.75		5.1.1925	6.50 hours
Galoya Junction	139.50			8.00 hours
Minneriya				
Polonnaruwa	161.00		1926	10.00 hours
Batticaloa	190.00		1927	

Station	Mileage from Colombo	Feet above Sea Level	Date Opened	Journey Time from Colombo
Galoya Junction	139.50			8.00 hours
Trincomalee	181.00		1927	